



State Planning Policy
Making or amending a local planning instrument
and designating land for community infrastructure

**Queensland Government** 

© The State of Queensland 2024.

140 280 560

Drawn Polygon Layer

Override 1

Cadastre (10k)

Cadastre (10k)

Important agricultural areas

Important agricultural areas

Stock route network

Stock route network

Agricultural land classification - class A and B

Agricultural land classification - class A and B



State Planning Policy
Making or amending a local planning instrument
and designating land for community infrastructure

Date: 21/05/2024

© The State of Queensland 2024.





State Planning Policy
Making or amending a local planning instrument
and designating land for community infrastructure

**Queensland Government** 

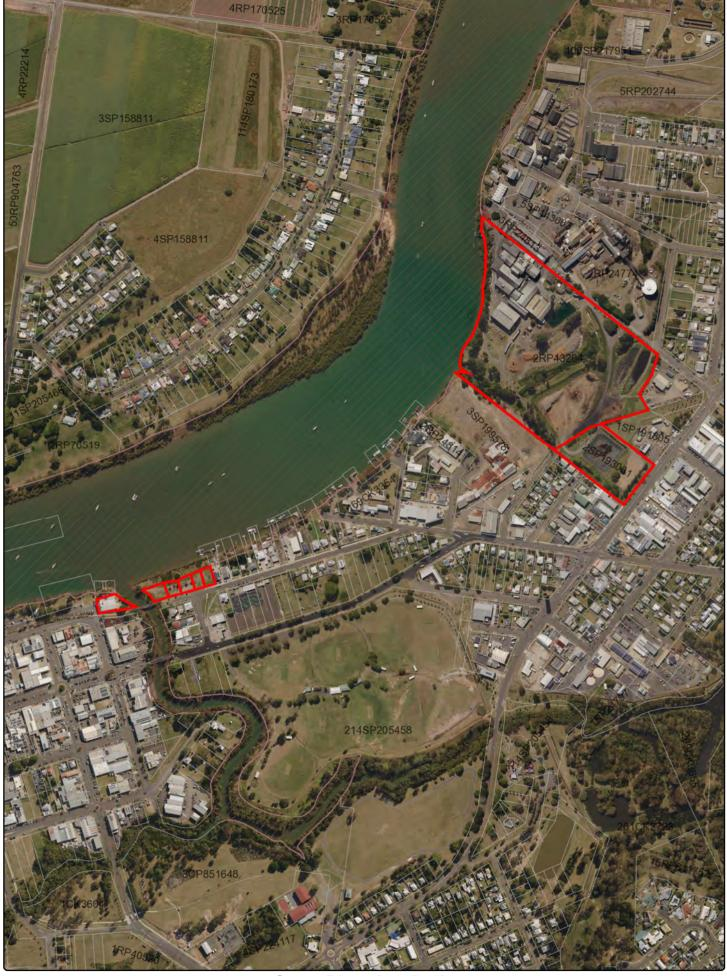
© The State of Queensland 2024

280 560

Drawn Polygon Layer		
Override 1		
Cadastre (10k)		
Cadastre (10k)		
Wildlife hazard buffer zone		
3km		
k <sub>y</sub> 8km		
13km		
Lighting area buffer 6km		
Lighting area buffer 6km		
Obstacle limitation surface contours		
Obstacle limitation surface contours		
Obstacle limitation surface area		

Obstacle limitation surface area







State Planning Policy
Making or amending a local planning instrument
and designating land for community infrastructure

**Queensland Government** 

© The State of Queensland 2024.

140 280 560

Drawn Polygon Layer

Override 1

Cadastre (10k)

Cadastre (10k)

Coastal management district



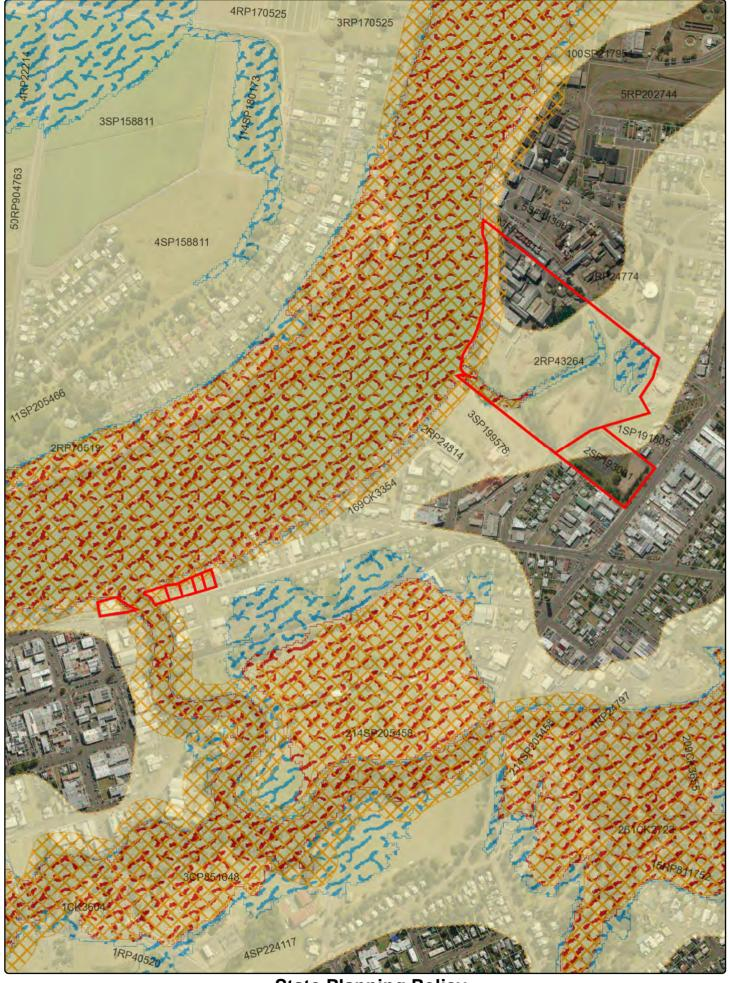
Coastal management district



State Planning Policy
Making or amending a local planning instrument
and designating land for community infrastructure

Date: 21/05/2024

© The State of Queensland 2024.





State Planning Policy
Making or amending a local planning instrument
and designating land for community infrastructure

**Queensland Government** 

© The State of Queensland 2024.

140 280 420 560

## Drawn Polygon Layer

Override 1

## Cadastre (10k)

Cadastre (10k)

## Erosion prone area



Erosion prone area

## High storm tide inundation area



High storm tide inundation area

## Medium storm tide inundation area



Medium storm tide inundation area

### Flood hazard area - Level 1 - Queensland floodplain assessment overlay



Flood hazard area - Level 1 - Queensland floodplain assessment overlay

## Flood hazard area - local government flood mapping area

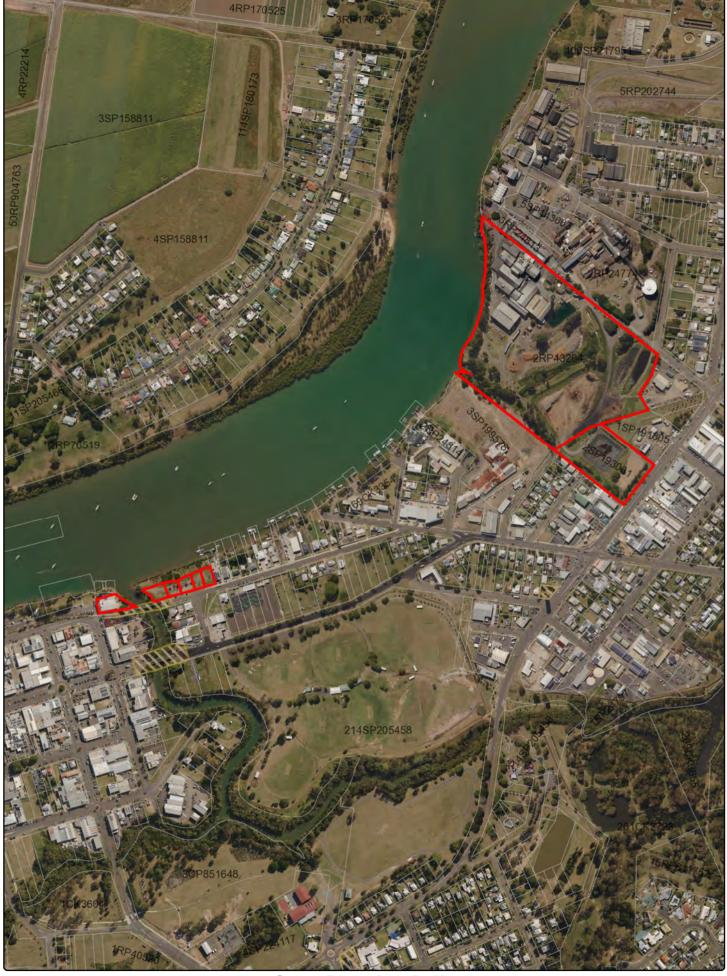


Flood hazard area - local government flood mapping area



and designating land for community infrastructure







State Planning Policy
Making or amending a local planning instrument
and designating land for community infrastructure

**Queensland Government** 

© The State of Queensland 2024.

140 280 560

Drawn Polygon Layer

Override 1

Cadastre (10k)

Cadastre (10k)

State heritage place



State heritage place

National heritage place



National heritage place



State Planning Policy
Making or amending a local planning instrument
and designating land for community infrastructure

Date: 21/05/2024

© The State of Queensland 2024.





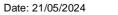
# State Planning Policy Making or amending a local planning instrument and designating land for community infrastructure

## **Queensland Government**

© The State of Queensland 2024.

140 280 420 560

Drawn Polygon Layer		
	Override 1	
Cadastre (10k)		
	Cadastre (10k)	
MSES - Regulated vegetation (intersecting a watercourse)		
	MSES - Regulated vegetation (intersecting a watercourse)	
MSES - Wildlife habitat (special least concern animal)		
	MSES - Wildlife habitat (special least concern animal)	
MSES - Legally secured offset area (offset register)		
	MSES - Legally secured offset area (offset register)	
MSES - Legally secured offset area (regulated vegetation offsets)		
	MSES - Legally secured offset area (regulated vegetation offsets)	
MSES - Regulated vegetation (category R)		
	MSES - Regulated vegetation (category R)	

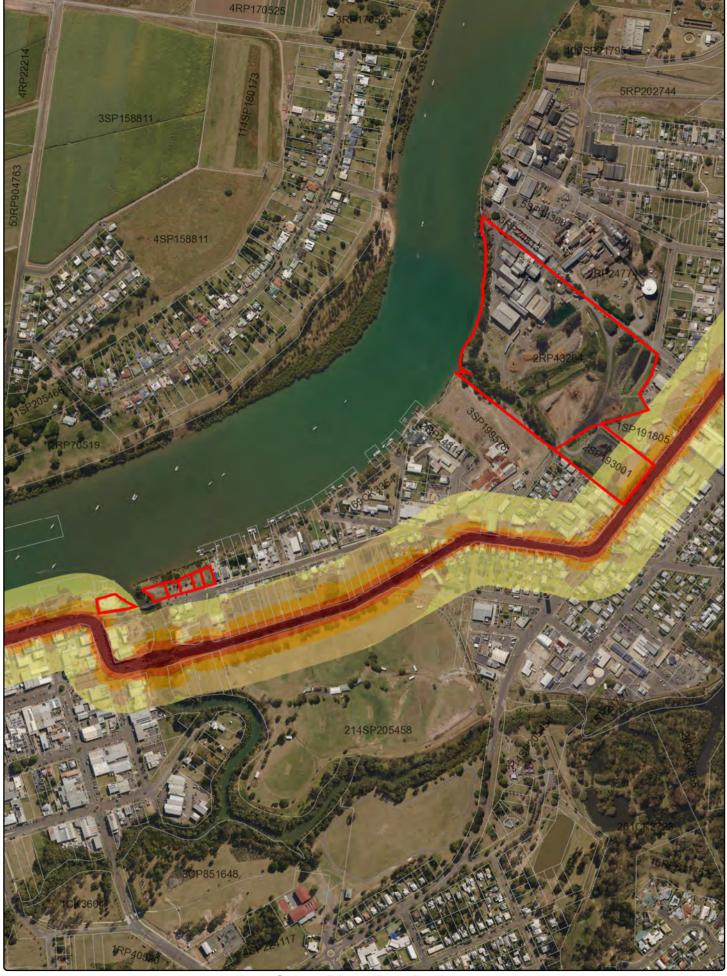




State Planning Policy
Making or amending a local planning instrument and designating land for community infrastructure



**Queensland Government** 





State Planning Policy
Making or amending a local planning instrument
and designating land for community infrastructure

**Queensland Government** 

© The State of Queensland 2024.

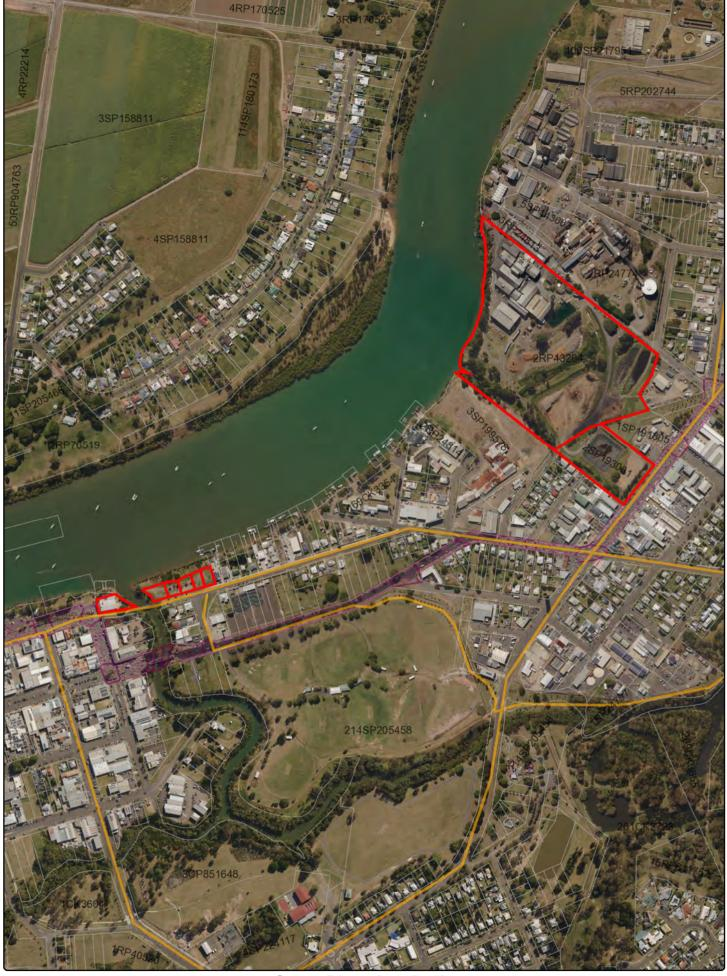
140 280 560

# Drawn Polygon Layer Override 1 Cadastre (10k) Cadastre (10k) Noise corridor - State-controlled road (MANDATORY area) Category 0: Noise Level < 58 dB(A) Category 1: 58 dB(A) =< Noise Level < 63 dB(A) Category 2: 63 dB(A) =< Noise Level < 68 dB(A) Category 3: 68 dB(A) =< Noise Level < 73 dB(A) Category 4: Noise Level >= 73 dB(A)



State Planning Policy
Making or amending a local planning instrument

and designating land for community infrastructure





State Planning Policy
Making or amending a local planning instrument
and designating land for community infrastructure

**Queensland Government** 

© The State of Queensland 2024.

140 280 560

Drawn Polygon Layer

Override 1

Cadastre (10k)

Cadastre (10k)

Active transport corridor

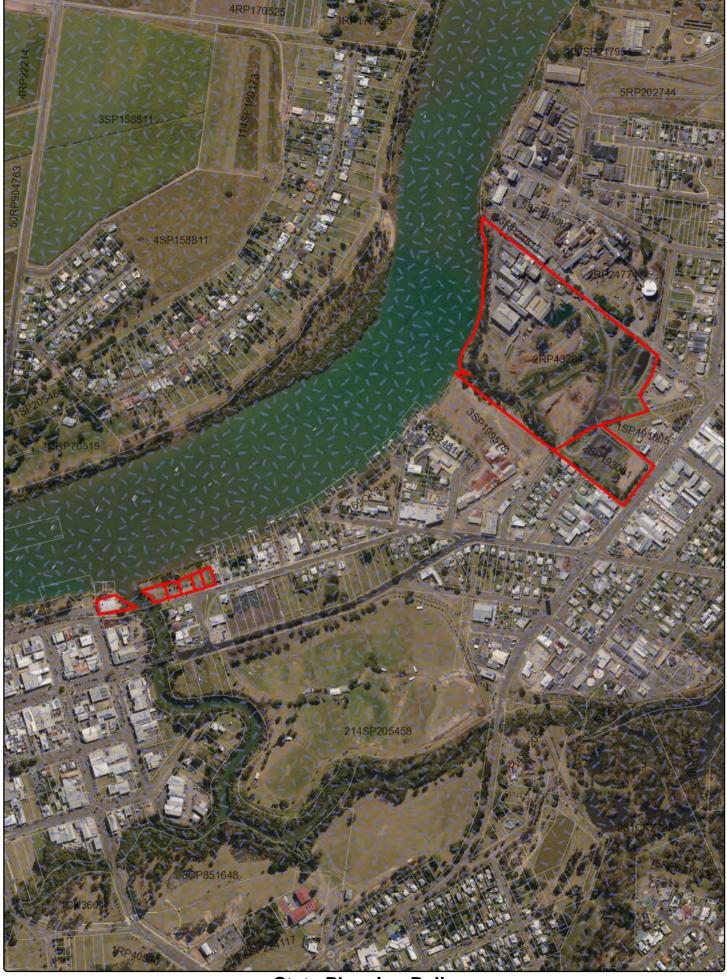
Active transport corridor

State-controlled road

State-controlled road



State Planning Policy
Making or amending a local planning instrument
and designating land for community infrastructure





State Planning Policy
Making or amending a local planning instrument
and designating land for community infrastructure

**Queensland Government** 

© The State of Queensland 2024.

140 280 560

Drawn Polygon Layer		
	Override 1	
Cadastre (10k)		
	Cadastre (10k)	
Slightly disturbed waters		
三	Slightly disturbed waters	
Climatic regions - stormwater management design objectives		
	Climatic regions - stormwater management design objectives	

Urban water supply storage



Urban water supply storage



State Planning Policy
Making or amending a local planning instrument and designating land for community infrastructure